

South Boulder Mines

Managing Director: Lorry Hughes



World's Shallowest Potash Deposit

Mines and Money - London

1st December 2010

www.southbouldermines.com.au (ASX: STB)

Geo Surveys International conducting a ground gravity survey over known mineralisation at the Colluli Potash Project, Eritrea.

1. Executive Summary

SOUTH BOULDER MINES

- ASX Listed October 2003 (ASX: STB), (SO3-Ber), (SO3-Fra); and
- Three outstanding projects: potash, nickel and gold.

Colluli Potash Project, Eritrea.

PROJECTS

- World class buried evaporite potash project in Eritrea;
- 4.5km² of potash mineralisation identified and growing;
- Potash assays returned up to 44% KCl (28% K₂O) from 28.68m depth; World's shallowest deposit;
- Exploration target of 300-500Mt @ 21-25% KCl , <100m depth;
- Currently drilling, JORC/43-101 resource in December, scoping study due in March quarter;
- Initial strategy to define a 1.5Mt p.a open pit operation and produce in 2015 – expect expansion to 3Mt p.a., 7% of world production;
- At USD\$400/t potash potential revenue of ~ \$0.6 1.2bn p.a.

Duketon Greenstone Belt Projects, Western Australia.

- New Nickel Sulphide Discovery "Australia's most exciting greenfields nickel discovery"
- Independence Group earning 70% of nickel upon completion of BFS; and 5.20m @ 9.13% Ni, 1.09% Cu, 0.21% Co and 7.09g/t PGEs (2.20g/t Pt, 1.74g/t Pd, 0.82g/t Rh, 1.79g/t Ru);
- Mining Lease granted on 19th of November 2010;
- Currently drilling and conducting scoping study work;
- STB has 100% of Gold Rights on the DNJV and additional tenure in the Duketon Greenstone Belt.



Shallow carnallite mineralisation from COL-001, Colluli Potash Project, Eritrea.



Outstanding Nickel - copper – PGE mineralisation from the Duketon Nickel Project W.A.

2. Company Snapshot

COMPANY DETAILS

Market cap @ \$1.31/share)	\$91.1M
Ordinary Shares	69.6M
Cash/NTA	\$6.0M
Unlisted Options	32.9M
Top 40 Shareholders	62%
Sprott Asset Management	15.6%



Logging potash drill core at Colluli.

BOARD

Terry Grammer (Chairman) + 35 years experience, discovered Cosmos Nickel Deposit and was a founder of Western Areas NL;

Lorry Hughes (Managing Director) + 18 years experience, U, Au, Pb mining and exploration, Aust., SE Asia;

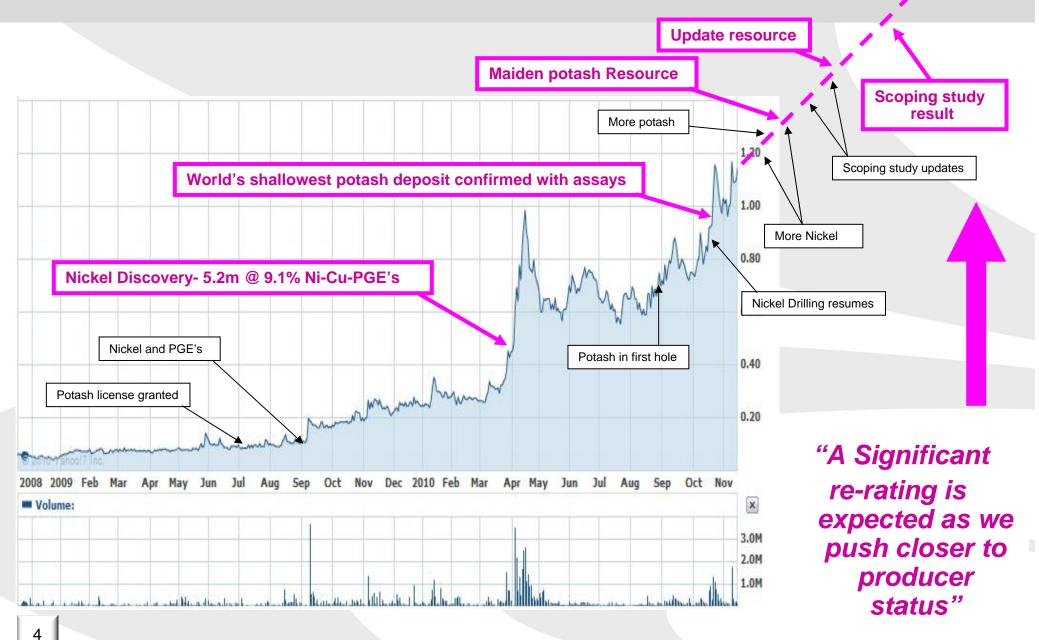
Liam Cornelius (Executive Director) + 18 years experience, Au, Ni, company founder, Aust., SE Asia, Africa;

ERCOSPLAN (Potash Consultant) +50 years experience in planning and execution of projects in the potash and mineral salt industry. World renowned experts.



COL-004 drill core showing high grade carnallitite and kainitite mineralisation.

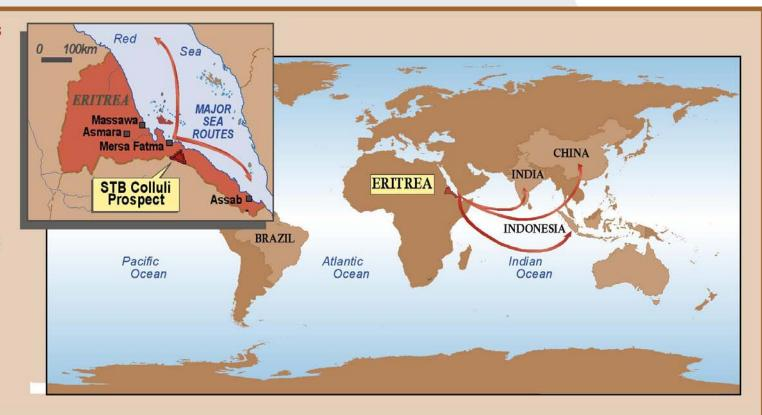
3. Share Price Performance and Activities



5. Colluli Potash Project Ticks a lot of Boxes

Colluli Potash Project Ticks a lot of Boxes

- Close to port and markets (70km to Mersa Fatma)
- Size and grade of targets (Massive deposits, huge mine lives)
- Shallow potash horizons (25 to 400m deep)
- Underlying demand for Potash (Irreplaceable)
- Mining methods (Potential for low cost solution to mining)
- Two products can be produced (KCl and K₂SO₄)
- Solar evaporation (Energy use 40% of opex at other sites)
- Geothermal energy (Known hot spots in region)
- No known significant environmental issues

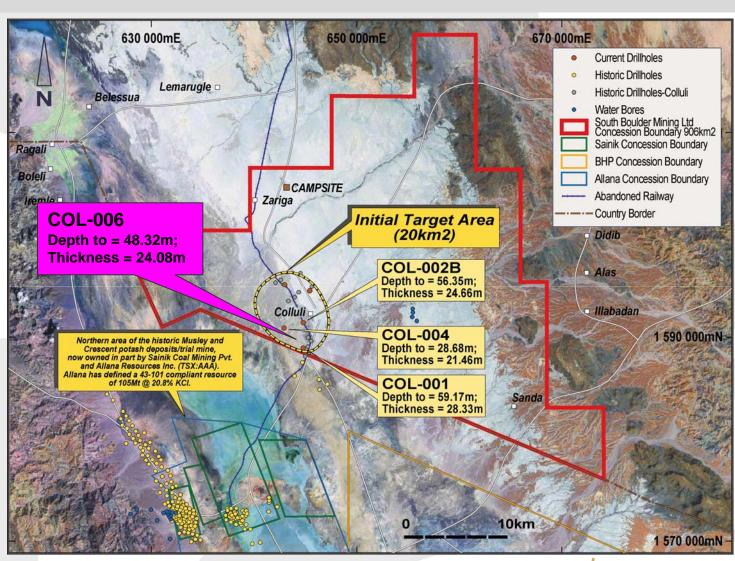






5. Colluli Potash Project (CONT'D)

- Scoping study into a world first open cut potash mine is underway;
- This hasn't been done before because there are no deposits with these grades of potash so shallow;
- Potash mineralisation zones average 24.8m thick;
- Houston Formation potash rich layers have been intersected up to 45m thick at Musley, only 15kms from Colluli:
- Exploration target of 300-500Mt @ 21-25% KCI has an in ground value of up to ~ \$40bn at current prices of KCI;
- Sylvite- KCI Carnallite – KMqCl₃.6(H₂O) Kainite – MgSO₄KCI.3(H₂O)





✓ All ore types have been mined and processed together in the past

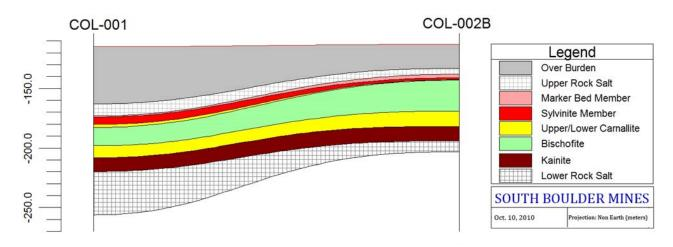


6. What is Happening Next

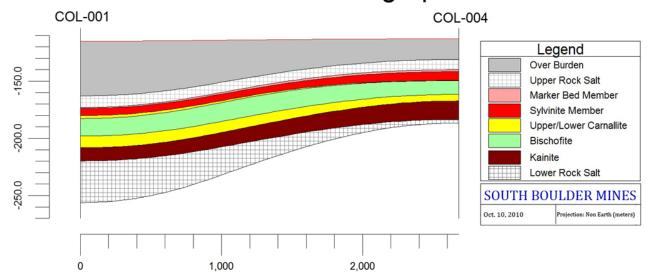
- Continue drilling potash;
- Compile JORC/43-101 compliant resource in December;
- Award DHole geophysics contract for March quarter;
- Complete scoping study, by mid 2011;
- Award seismic survey for Dec quarter 2011;
- JORC/43-101 resource update;
- Decide on path for full feasibility studies by mid 2011.

Significant activity

COL-001 - COL-002B Stratigraphic Cross-Section



COL-001 - COL-004 Stratigraphic Cross-Section



8. Duketon Nickel Project

QUALITY • NICKEL ASSETS

Green fields massive Ni-Cu-PGE mineralisation discovery;

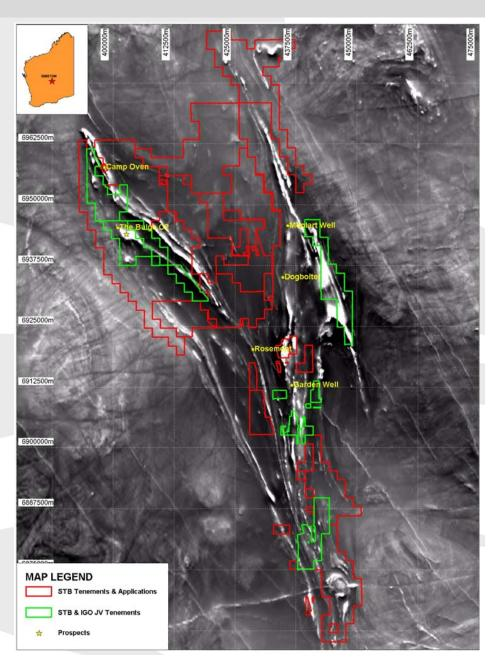
ROSIE MASSIVE SULPHIDES

- Hole TBDD098 5.20m @ 9.13% Ni, 1.09% Cu, 7.09g/t PGE's (2.20g/t Pt, 1.74g/t Pd, 0.82g/t Rh, 1.79g/t Ru) (TW~3.3m);
- Hole TBDD087 4.55m @ 4.05% Ni, 0.74% Cu, 2.71g/t Pt+Pd (TW~2.4m);
- Hole TBDD093 3.20m @ 3.20% Ni, 0.41% Cu, 2.37g/t Pt+Pd (TW~1.8m) including;
 - 1.68m @ 4.21% Ni, 0.46% Cu;
- Preliminary met work has been highly encouraging;
- Further positive results at C2;

C2 DISSEMINATED SULPHIDES

- 9.70m @ 1.11% within a broader zone of 25.50m @ 0.70% Ni;
- 50.00m @ 0.92% Ni, 0.04% Cu, 0.08g/t
 Pt+Pd from 275.0m, including 37.00m @ 1.05% Ni.

Brand new discovery



8. Duketon Nickel Project (CONT'D)

MASSIVE NICKEL SULPHIDES FROM ROSIE

TBDD098 - 5.20m Massive Sulphide Intercept.

Nickel = 9.13%

Copper = 1.09%

Cobalt = 0.21%

PGE's = 7.09q/t

Platinum = 2.22g/t

Palladium = 1.74g/t

Rodium = 0.82g/t

Ruthenium = 1.79g/t

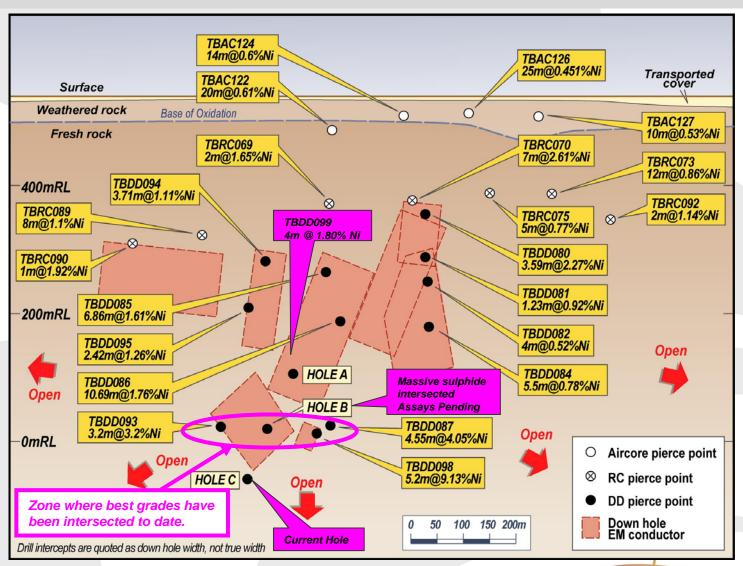
In ground Value > USD\$2,400/t



8. Duketon Nickel Project (CONT'D)

QUALITY NICKEL SULPHIDE MINERALISATION IS OPEN; MUCH MORE DRILLING IS REQUIRED

MINERALISATION
CURRENTLY
INTERSECTED
OVER 750m
STRIKE; 400m DIP
HIGHEST GRADE
MINERALISATION
IS CONTINUOUS
FOR AT LEAST
250M



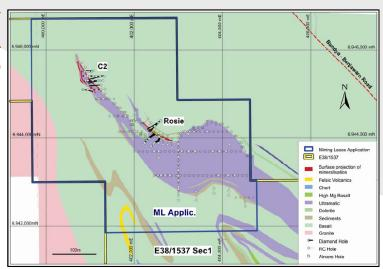
Interpreted DHTEM survey results suggest the strongest mineralisation is between holes TBDD093 and TBDD098; drilling in the area currently.

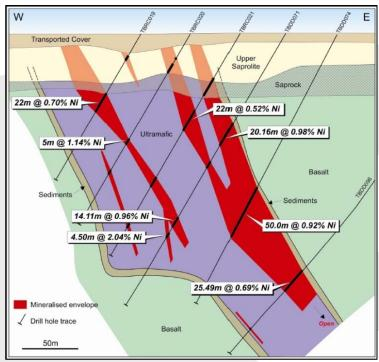


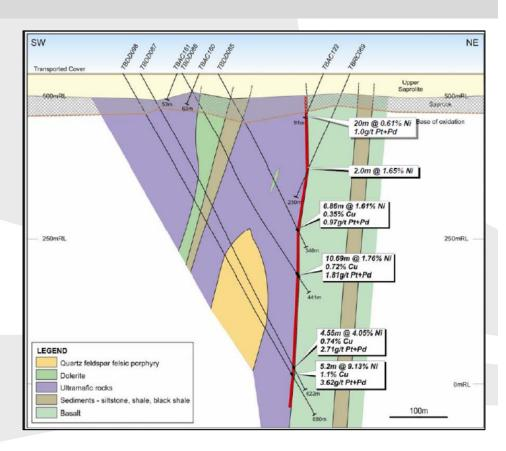
8. Duketon Nickel Project (CONT'D)

QUALITY NICKEL ASSETS

MINING LEASE GRANTED







"The most promising and exciting Greenfields nickel project in Australia". Terry Grammer.



9. Reasons to Invest

- South Boulder has recently discovered the world's shallowest potash deposit at Colluli, drilling and scoping study work underway;
- ✓ South Boulder with JV Partner Independence has recently discovered the Rosie and C2 Ni-Cu-PGE deposits, drilling and scoping study work underway;
- ✓ The Colluli project is situated in a prime infrastructure location in an emerging potash province;
- ✓ The potash sector has excellent long term growth drivers and there is a large amount of sector interest. Large multinational resource companies participate in the sector, BHP, Vale, Potash Corp, competitor activity;
- ✓ Increased level of company promotion in key markets that understand the potential of potash, USA, Canada, Europe, Asia;
- ✓ Tight capital structure with 69.6M shares on issue; highly leveraged to success;
- ✓ Well funded with approximately \$6.0M in liquid assets + option conversions;
- On-going news flow from drilling and scoping study results in coming months.

CONTACT

Lorry Hughes BSC. MAUSIMM Managing Director

Mobile 0400 038 439
Int. Mobile +61 400 038 439
Telephone +61 8 6315 1444
Facsimile +61 8 9478 7093
lorry@southbouldermines.com.au
www.southbouldermines.com.au



Disclaimer

Forward-Looking Statements

The following presentation represents South Boulder Mine's best judgement at the time of presentation. This document is in summary form and does not purport to be all inclusive or complete. The contents include forward looking statements prepared on the basis of assumptions which may prove to be incorrect. This presentation should not be replied upon as a recommendation or forecast by South Boulder Mine Limited. No representation or warranty is made as to the accuracy, completeness or reliability of the information.

Competent Persons

Information that relates to Exploration Results including exploration data and geological interpretations is based on information compiled by Lorry Hughes who is a full time employee at South Boulder Mines Ltd. Exploration results from the Duketon Nickel JV has been supplied by Independence Group who are operator of the Duketon Nickel JV. Lorry Hughes is a member of the AusIMM and has experience which is relevant to the style of mineralisation and type of deposits under consideration, and to the activities which is being undertaken to qualify as Competent Persons as defined in the 2004 Edition of the 'Australasian Code for Reporting of Exploration Results, Mineral Resources and Ore Reserves'. Lorry Hughes consent to the inclusion in the report of the matters based on his information in the form and context in which it appears. The data, interpretation and diagrams for the Duketon Nickel JV have been provided courtesy of Independence.

JORC- Exploration Targets

It is common practice for a company to comment on and discuss its exploration in terms of target size and type. The information in this presentation relating to exploration targets should not be misunderstood or misconstrued as an estimate of Mineral Resources or Ore Reserves. Hence the terms Resource(s) or Reserve(s) have not been used in this context. The potential quantity and grade stated or implied is conceptual in nature, since there has been insufficient work completed to define them beyond exploration targets and it is uncertain if further exploration will result in the determination of a Mineral Resource.

